## Survey Map

In order to preserve the scale, the map should be printed in colour onto A3 paper.

When printing, select 'Actual size'. Do not select 'Fit' as this will re-size the map. You may need to change the paper size to A3. Ensure the orientation is Portrait.

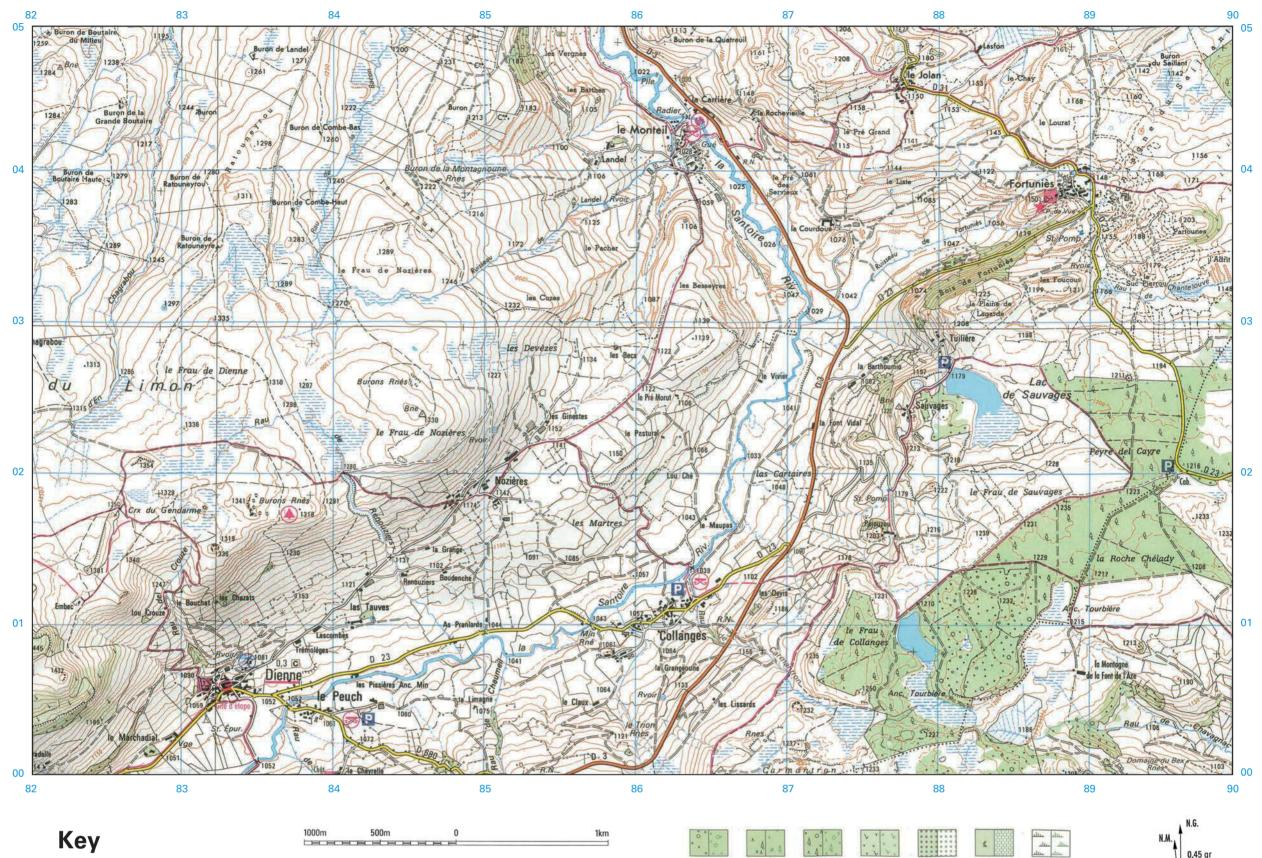
https://xtremepape.rs/

## **Fortuniès**

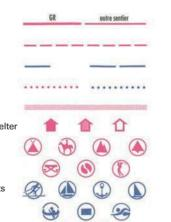


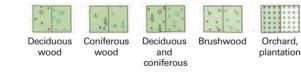
198214/3

Ľ.

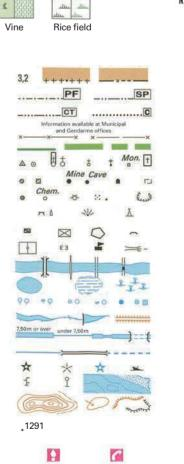


Signposted route along footpath (GR, other) Interesting unsignposted route along footpath Cross-country or high mountain skiing route Hard part of hiking trail Boundary of restricted zone Refuge hut or overnight stopping place with keeper, without keeper. Shelter Campsite. Riding centre. Climbing site with facilities. Hang-gliding area Leisure area. Tennis. Golf Cross-country skiing centre. Yachting harbour. Anchorage. Sailing sports Canoeing (launching place). Swimming-pool. Bathing-place





Communal population in thousands. State boundary with monuments Boundary and chief town of department, of arrondissement Boundary and chief town of canton, of commune Military camp boundary, boundary of artillery range restricted zone State forest boundary. Boundary of nature park, of outer protected zone Triangulation station. Church. Chapel, oratory. Calvary. Monument. Cemetery Isolated tower, keep. Entrance to underground excavation. Cave dwelling. Ruins Oil storage tank. Chimney. Wind pump. Pylon. Quarry Megalithic monument : dolmen, menhir. Viewpoint. Campsite Town hall. Covered market, glasshouse. Fort Sports ground. Tennis. Refuge. Ski jump



0°24

## Resort with tourist interest

City of artistic interest. Spa, openair, winter sports, seaside resort Town of tourist interest, activity centre, notable site or building Notable monument. Divers place of interest. Tourist information centre Station or stopping-place open to passenger traffic

Prohibited road for motor vehicles. Parking area

Saint-James way

Motorway : tollgate, service areas, resting areas

Dual carriageway

Main road

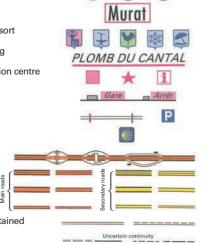
Narrow road

Other narrow road : regularly maintained, not regularly maintained Cart track. Footpath

Road under construction. Road tunnel

Road : on embankment, in cutting. Road and track lined with trees Earth bank. Unidentified linear feature. Hedge Railway : double track, single track. Electrified railway. Narrow gauge track Railway : rack-railway, abandoned, dismantled

Electricity transmission line. Aerial cableway. Ski-lift or chair-lift



 $=== \Longrightarrow \models$ 

-----

· \_ \_ \_ \_ \_

Bridge. Footbridge. Ford. Ferry

Perennial body of water. Area liable to flooding. Marsh or swamp Spring. Fountain. Well. Cistern. Water tower. Water tank Stream lined with trees. Cascade. Dam. Dike Navigable canal, feeder. Lock. Underground canal Aqueduct : surface, elevated, underground Lighthouse. Light. Lightship. Wreck Semaphore. Beacon. Depth contours are taken from the SHOM maps Contours at 10m. vertical interval. Depression. Slope Spot height (metres above sea level)

Means of civil security (perennial or seasonal) Police station. Isolated telephone station

## ESPACE IGN 107 RUE LA BOÉTIE 75008 PARIS - www.ign.fr

RÉALISÉ ET ÉDITÉ PAR L'INSTITUT GÉOGRAPHIQUE NATIONAL. © IGN PARIS 2007. ÉDITION 4. © FFRP 2007 pour les tracés des titinéraires de randonnée et de promenade GR®, GR Pays®, PR® (marques déposée par la FFRP). Toute reproduction interdite. Achevé d'imprimer Octobre 2007 - Dépôt légal Octobre 2007